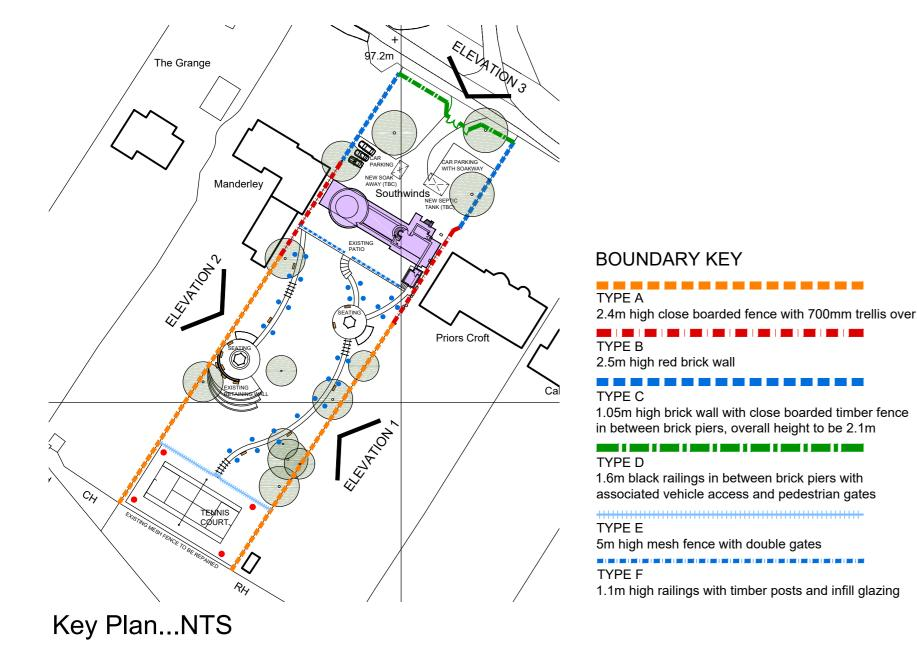
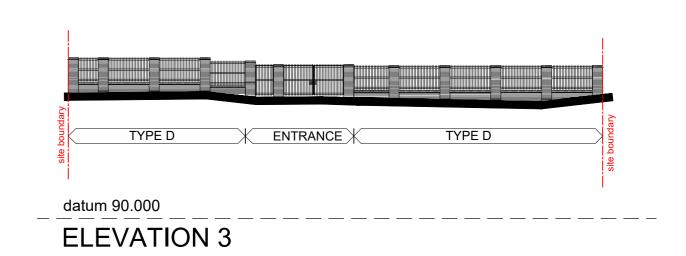


ELEVATION 2



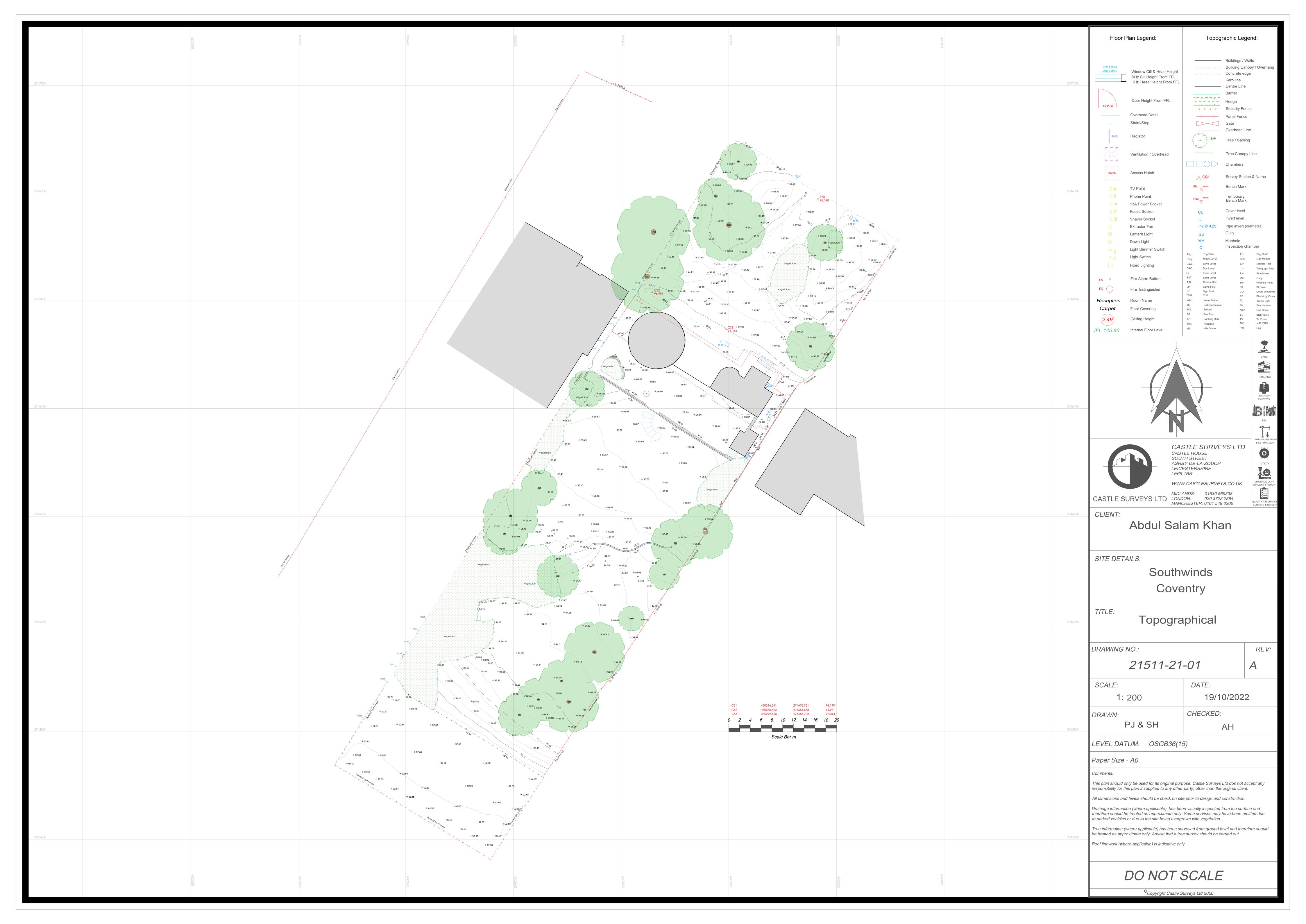


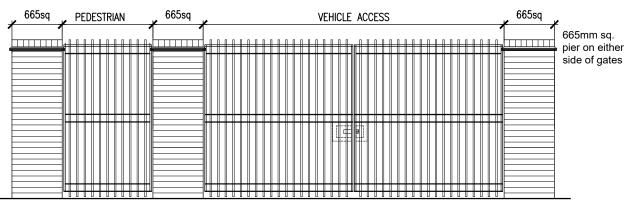
NOTE:

SITE SECTION IS BASED ON TOPOGRAPHICAL SURVEY CONDUCTED BY CASTLE SURVEY LTD

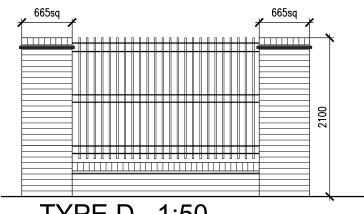
Revision

Project: Proposed Landscaping and Boundary Treatments at Southwinds							ilyasArchiTechLtd
Site Address: Southwinds Cryfield Grange Road, Coventry, CV4 7AQ							architecture - planning - project management - development
Drawing title: Boundary Elevations						Drawn : Si	
brawing due: Dodition y Elevations						Scale: 1:250@a2	t 07853 312573
Drawing Number	: A233	PL	13			Date: Oct 2022	e info@ilyasarchitech.co.uk





TYPE D (gate elevations)...1:50



665mm sq. pier

close boarded

fence between

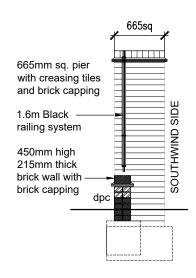
1.05 high 215mm thick brick wall

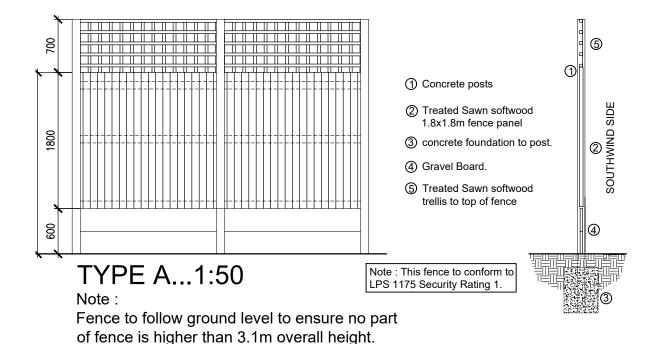
with brick capping

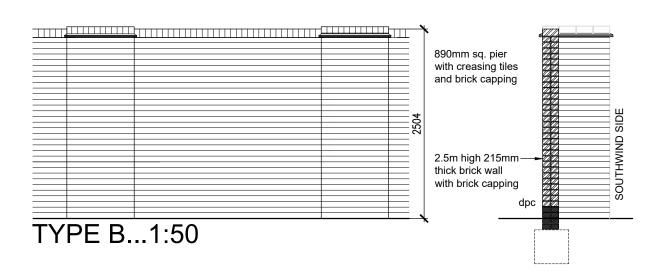
with creasing tiles and brick capping


TYPE D...1:50

Ш









TYPE C...1:50

TYPE F...1:50

NOTE:

THIS DRAWING IS BASED ON AN OS MAP

TREES SHOWN ARE INDICATIVE ONLY.

C 26.09.22 LPA comments

B 16.09.22 LPA comments

A 28.07.22 types B, C and D amended

Revision



Boundary Treatment Plan...1:500